

Figure 1. Spanish Map of Keelong and Tamsui Harbor, 1626. Source: José Eugenio Borao Mateo, *Spaniards in Taiwan*. (Taipei: SMC Publishing Inc., 2001), xliii.



Figure 2. Dutch Map of Tamsui Harbor, 1629. Source: Mateo, Spaniards in Taiwan, xlv.




Figure 3. Dutch Map of Taipei Basin, 1654. Source: Wei Dewen and Gao Chuanqi. *Chuanyue shikong kan Taibei: Taibei jiancheng 120 zhounian: guditu, jiuxinxiang, wenxian, wenwu zhan.* Taibei: Taibei zhengfu wenhuaju, 2004), 10.




Figure 4. 1663 *Fujian Tongzhi* Map. Source: Wang Cunli, Hu Wenqing, *Taiwan de guditu: Ming Qing shiqi* (Taibei: Yuanzu, 2002), 111.



Figure 5. 1659 Taiwan ditu, detail. Source: National Library reproduction, 1982.



Figure 6. 1659 Taiwan ditu, detail. Source: National Library reproduction.

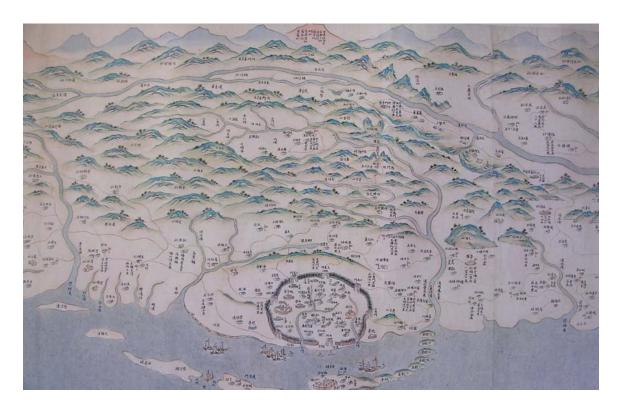


Figure 7. 1659 Taiwan ditu, detail. Source: National Library reproduction.



Figure 8. 1879 *Quan Tai qianhoushan yutue*. Source: Wei and Gao, *Chuanyue shikong kan* Taibei, 18. Red markings of walled cities added by Wei and Gao.

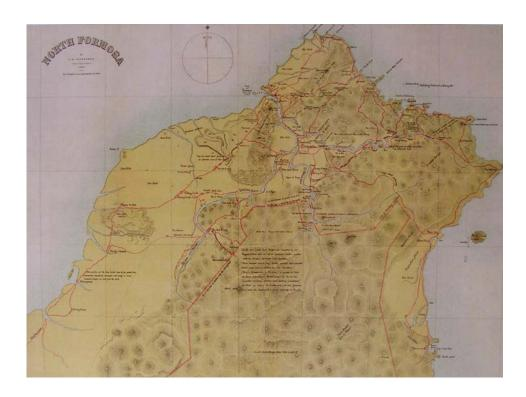


Figure 9. 1882 North Formosa. Source: Wei and Gao, Chuanyue shikong kan Taibei, 19.

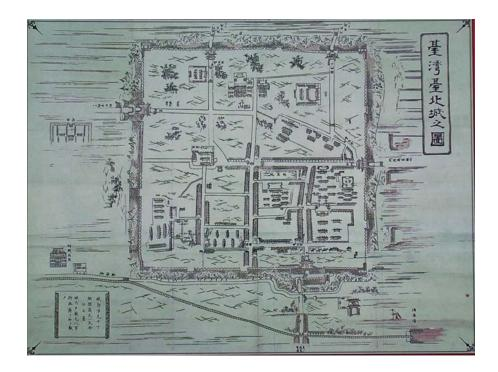


Figure 10. 1896 *Taiwan Taibeicheng zhi tu*. Source Wei and Gao, *Chuanyue shikong kan*, 20.

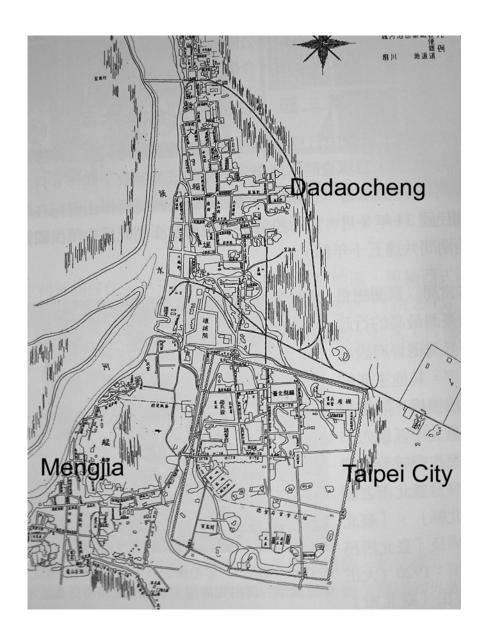


Figure 11. December 1895 map, with labeling by author. Source: National Library, Taiwan Branch.

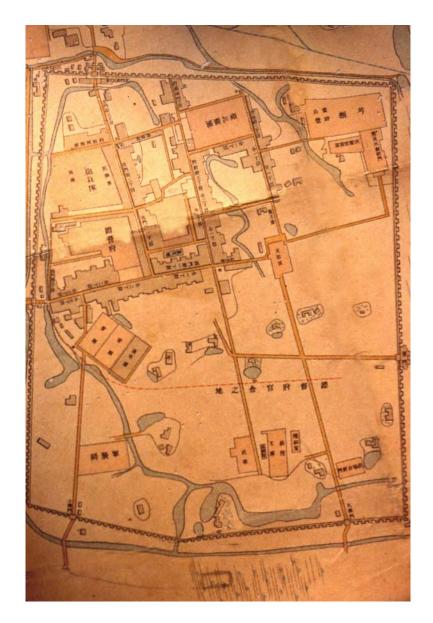


Figure 12. 1897 map, detail. Source: Tabeishi wenxianhui.



Figure 13. 1900 *Taibei chengnei shiqu jihua tu*. Source: *Taibeixian bao*, No. 188 (August 23, 1900), 114.

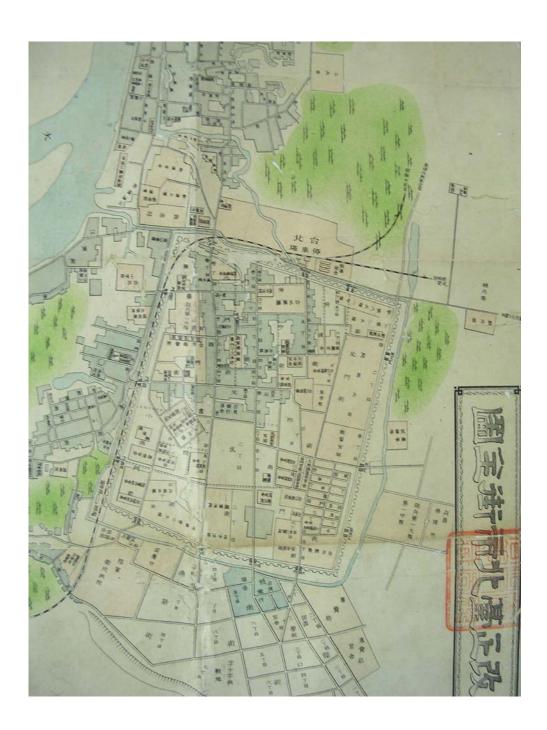


Figure 14. 1901 Planning Map, including newly planned southern suburbs. Source: National Library, Taiwan Branch.

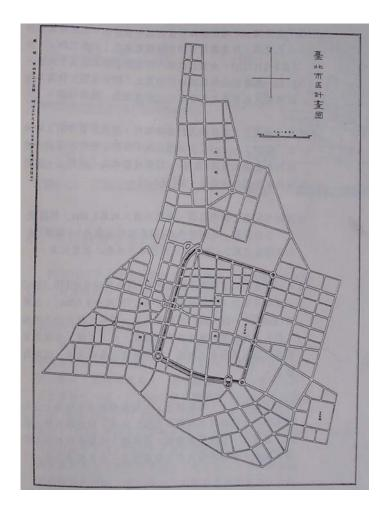


Figure 15. 1905 Planning Map: Source: National Library, Taiwan Branch.

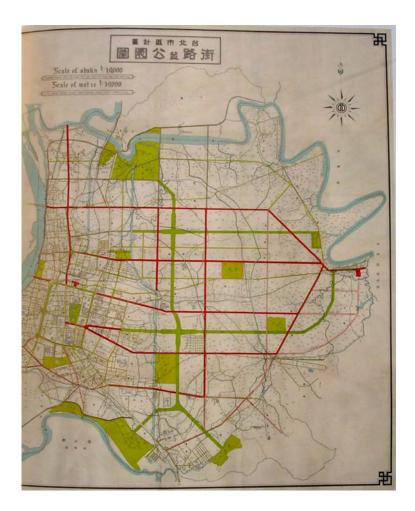


Figure 16. 1932 Planning Map Source: Taibei wenxianhui.




Figure 17. Comparison of Streets before and after the 1911 renovations. Source: *Taihokushi kyoōchō kaichiku kinene shashinchō* (Taibei: 1931), no page number.

.

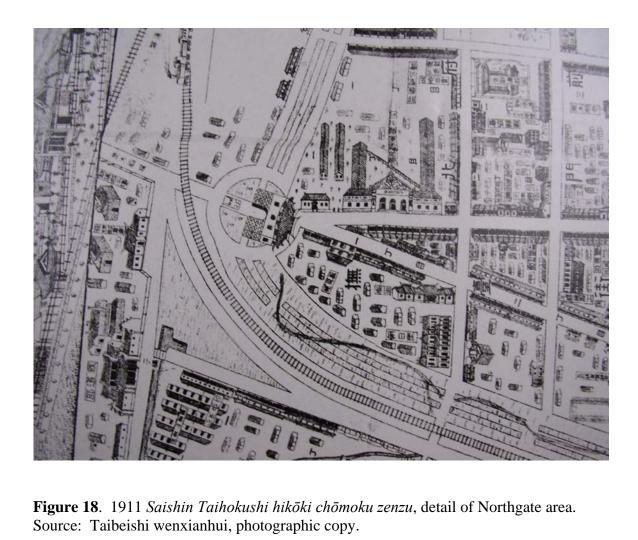


Figure 18. 1911 Saishin Taihokushi hikōki chōmoku zenzu, detail of Northgate area. Source: Taibeishi wenxianhui, photographic copy.

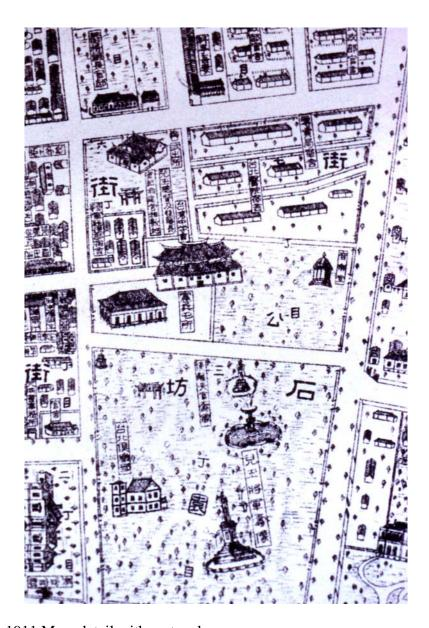


Figure 19. 1911 Map, detail with cartouches.





Figure 20. 1935 Bird'eye-view of Island. Source: Zhuang Yongming, *Taiwan Niaokantu* (Taibei: Yuanliu, 1996), map no. 1.



Figure 21. 1935 Map of Taihoku, produced for the Taiwan Exposition. Source: Taibeishi wenxianhui.



Figure 22. 1935 Map of Taihoku, Detail of park, marked as site for exposition (cartouches in balloons).



Figure 23. 1935 Map of Taihoku, Detail of Tamsui.

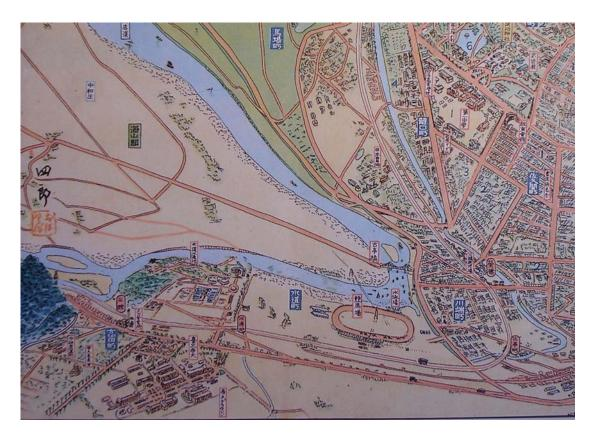


Figure 24. 1935 Map of Taihoku, Detail of Taihoku Imperial University.



Figure 25. 1935 Map of Taihoku, Detail of Shrine and Mountain Spas.



Figure 26. 1935 Map of Taihoku. Detail of Guanyin Mountain and the Coast.



Figure 27. 1945, Taihoku-Matsuyama, Formosa (Taiwan) map, detail. Source: Army Map Service, U.S. Army.

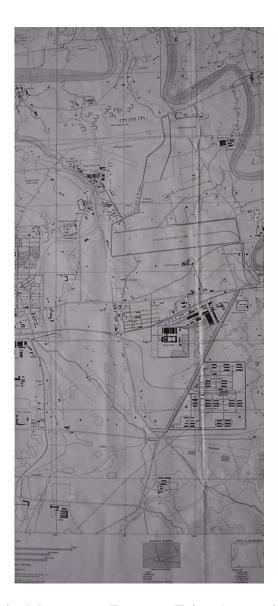


Figure 28. 1945, Taihoku-Matsuyama, Formosa (Taiwan) map, detail. Source: Army Map Service, U.S. Army.



Figure 29: 1946 Tourist Sketch Map of Taipei, detail. Source: Taibeishi wenxianhui.